



**Hosted by Old Colony Planning Council, OCPC** 

## Old Colony Planning Council

At Old Colony Planning Council, we assist cities and towns in planning for present and future needs, utilizing our local knowledge, technical expertise, and regional collaboration.



Laurie Muncy, AICP

Director of Community Planning & Economic Development



**Elijah Romulus** 

Senior Comprehensive Planner

## Old Colony Planning Council

## **SERVING 17 Communities** through:

- Natural Resource and Environmental Planning,
- ➤ Transportation Planning,
- Comprehensive Land Use Planning,
- Economic Development,
- Geographic Information System Services,
- ➤ Area Agency on Aging.








#### What is an Open Space & Recreation Plan?

- Roadmap for prioritizing open space and recreation projects and expenditures.
- Prerequisite for MA Division of Conservation Service Grants.
- Public Process.
- Plan components:
  - Plan Summary & Introduction
  - Community Setting
  - Environmental Inventory
  - Inventory of Lands
  - Community Goals
  - Analysis of Needs
  - Goals & Objectives
  - 5-Year Action Plan
  - Public Comments
  - ADA Inventory

Image: D.W. Field Park

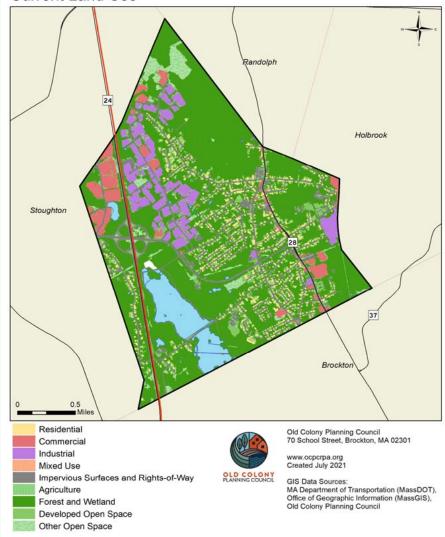


### What is Open Space?

- Conservation Land,
- Forested Land,
- Agricultural Land,
- Athletic Fields,
- Playgrounds,
- Small/Pocket Parks,
- Green Buffers along Roadways, and/or
- Undeveloped Land of Conservation/Recreation Interest.

Image: D.W. Field Park

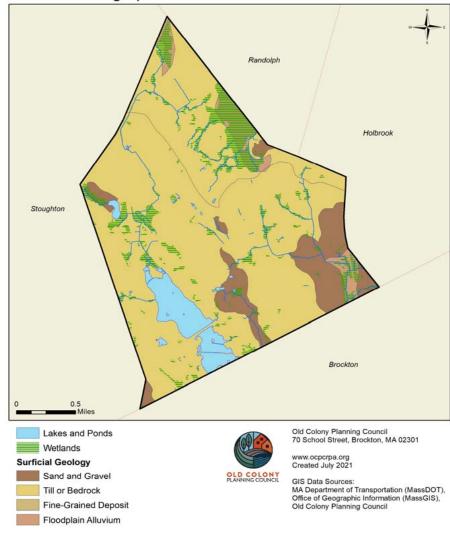
#### **Current Land Use**



## **Open Space Maps**

By Andrew Vidal - Old Colony Planning Council

#### Soils and Geographic Features



## **Open Space Maps**

By Andrew Vidal - Old Colony Planning Council





1974 Master Plan

2001 Master Plan

2004 Community Development Plan



2011 Community Services Need Study

2019 Housing Production Plan

**10** 2020 ADA Transition Plan

FY2021-2025 Capital Improvement Plan

And more!

Image: D.W. Field Park





### **2010 GOALS & OBJECTIVES**

#### DeMarco Park

- Heavy public outreach on that park
- Access and egress issues for use as a band stand
- Lack of signage
- Crosswalk concerns
- Handicapped accessible
- Landscape Plan/Design taken over by Town Administrator



#### Pocket parks along old industrial

- Stormwater management
- Survey q: are people aware of parks in the area
- Make sure park and rec website shows the open space areas available
- Check with Laurie on DLTA and how Avon pays

Image: West Bridgewater Rail Trail

Source: https://www.pinterest.com/pin/78601955975915859/







Expand and Improve Recreational Opportunities

Protect Natural Resources and Biodiversity

Protect and Enhance Conservation Lands

Enhance DeMarco Park

ldentify underutilized parcels for pocket parks

Monitor OSRP Action Plan Progress



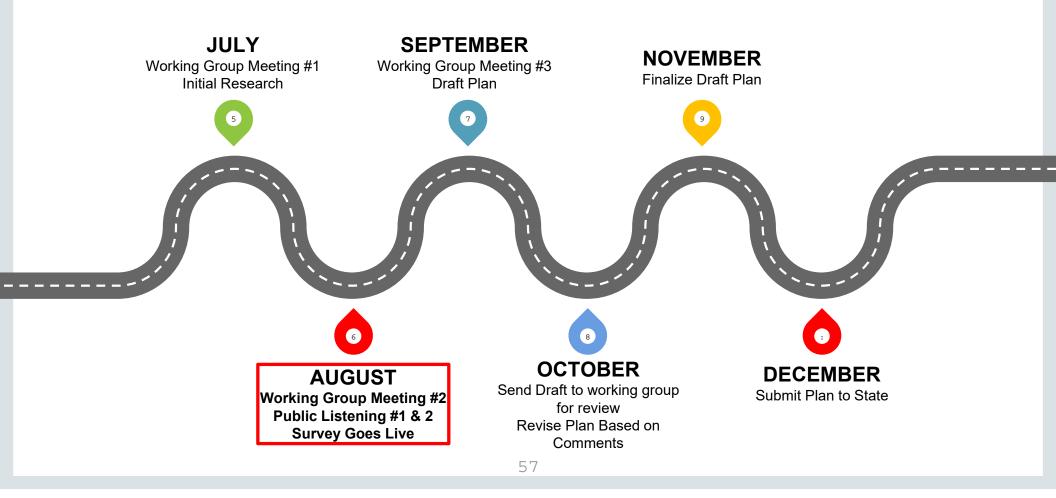


#### **PUBLIC PARTICIPATION PLAN**

- Purpose of Engagement,
- Stakeholders,
- Resources, Opportunities & Scale,
- Messaging & Approach
  - Survey
  - O Digital vs. In-Person
  - Outreach tools and logistics.
- Timeline
  - Survey goes live August
  - One August Listening Session
  - September Working Group Meeting #2
  - October: Draft plan
  - November: Working Group Meeting #3
  - One December Listening Session
  - January: Finalize Plan & Working Group Meeting #4
  - February: Submit Plan

Image: D.W. Field Park

### **Timeline**





#### **NEXT STEPS**

- Update Goals & Objectives,
- Set Dates for Public Listening Sessions,
- Set August working group meeting date,
- Acquire parcel inventory for analysis,
- Launch Survey,
- Citizen/staff photos for report.

Image: D.W. Field Park

### thanks!

# Any questions?

You can reach me at:
eromulus@ocpcrpa.org
or (508) 583-1833 ext. 217

